PO Box A1155, Sydney South NSW 1235. Phone: 02 9267 9728 Fax: 02 9267 9226

http://acssearch.urbispro.com.au

Note: Information contained in this document is provided by GlobalX Information Services Pty Ltd (ABN 99 073 436 414) www.globalx.com.au an approved broker.

LAND AND PROPERTY INFORMATION NEW SOUTH WALES - TITLE SEARCH

FOLIO: 1/128309

LAND

LOT 1 IN DEPOSITED PLAN 128309

LOCAL GOVERNMENT AREA NEWCASTLE

PARISH OF ALNWICK COUNTY OF NORTHUMBERLAND

PARISH OF HEXHAM COUNTY OF NORTHUMBERLAND

TITLE DIAGRAM DP128309

FIRST SCHEDULE

HUNTER WATER CORPORATION

(CN AF690392)

SECOND SCHEDULE (3 NOTIFICATIONS)

- 1 LAND EXCLUDES MINERALS (S.141 PUBLIC WORKS ACT, 1912)
- 2 X945291 EASEMENT FOR TRANSMISSION LINE AFFECTING THE PART OF THE LAND WITHIN DESCRIBED SHOWN 60 METRES WIDE IN DP636532

O838845 EASEMENT VESTED IN THE NEW SOUTH WALES ELECTRICITY TRANSMISSION AUTHORITY

3 AF690393 EASEMENT FOR ELECTRICITY AND OTHER PURPOSES AFFECTING THE PART SHOWN DESIGNATED (D) IN DP1088694

NOTATIONS

UNREGISTERED DEALINGS: NIL

*** END OF SEARCH ***

ADW Johnson Pty Ltd

PRINTED ON 29/5/2012

PO Box A1155, Sydney South NSW 1235. Phone: 02 9267 9728 Fax: 02 9267 9226 http://acssearch.urbispro.com.au

Note: Information contained in this document is provided by GlobalX Information Services Pty Ltd (ABN 99 073 436 414) www.globalx.com.au an approved broker.

LAND AND PROPERTY INFORMATION NEW SOUTH WALES - TITLE SEARCH

FOLIO: 1/1062240

LAND

LOT 1 IN DEPOSITED PLAN 1062240
AT HEXHAM
LOCAL GOVERNMENT AREA NEWCASTLE
PARISH OF HEXHAM COUNTY OF NORTHUMBERLAND

TITLE DIAGRAM DP1062240

FIRST SCHEDULE

STATE RAIL AUTHORITY OF NEW SOUTH WALES

(CA89250)

SECOND SCHEDULE (2 NOTIFICATIONS)

- 1 LIMITED TITLE. LIMITATION PURSUANT TO SECTION 28T(4) OF THE REAL PROPERTY ACT, 1900. THE BOUNDARIES OF THE LAND COMPRISED HEREIN HAVE NOT BEEN INVESTIGATED BY THE REGISTRAR GENERAL.
- 2 LAND EXCLUDES MINERALS (S.141 PUBLIC WORKS ACT, 1912) WITHIN THE PART(S) SHOWN SO INDICATED IN THE TITLE DIAGRAM

NOTATIONS

NOTE: THE CERTIFICATE OF TITLE FOR THIS FOLIO OF THE REGISTER DOES

NOT INCLUDE SECURITY FEATURES INCLUDED ON COMPUTERISED

CERTIFICATES OF TITLE ISSUED FROM 4TH JANUARY, 2004. IT IS

RECOMMENDED THAT STRINGENT PROCESSES ARE ADOPTED IN VERIFYING THE

IDENTITY OF THE PERSON(S) CLAIMING A RIGHT TO DEAL WITH THE LAND

COMPRISED IN THIS FOLIO.

UNREGISTERED DEALINGS: NIL

*** END OF SEARCH ***

ADW Johnson Pty Ltd

PRINTED ON 29/5/2012

PO Box A1155, Sydney South NSW 1235. Phone: 02 9267 9728 Fax: 02 9267 9226

http://acssearch.urbispro.com.au

Note: Information contained in this document is provided by GlobalX Information Services Pty Ltd (ABN 99 073 436 414) www.globalx.com.au an approved broker.

LAND AND PROPERTY INFORMATION NEW SOUTH WALES - TITLE SEARCH

FOLIO: 1/155530

 SEARCH DATE
 TIME
 EDITION NO
 DATE

 29/5/2012
 1:04 PM
 3
 4/10/2006

LAND

LOT 1 IN DEPOSITED PLAN 155530

AT HEXHAM

LOCAL GOVERNMENT AREA NEWCASTLE

PARISH OF NEWCASTLE COUNTY OF NORTHUMBERLAND

TITLE DIAGRAM DP155530

FIRST SCHEDULE

QUEENSLAND RAIL

(T AC641654)

SECOND SCHEDULE (6 NOTIFICATIONS)

- 1 RESERVATIONS AND CONDITIONS IN THE CROWN GRANT(S)
- 2 QUALIFIED TITLE. CAUTION PURSUANT TO SECTION 28J OF THE REAL PROPERTY ACT, 1900. ENTERED 14.7.2006 BK 4176 NO 957.
- 3 LIMITED TITLE. LIMITATION PURSUANT TO SECTION 28T(4) OF THE REAL PROPERTY ACT, 1900. THE BOUNDARIES OF THE LAND COMPRISED HEREIN HAVE NOT BEEN INVESTIGATED BY THE REGISTRAR GENERAL.
- 4 LAND EXCLUDES THE MINERALS REFERRED TO IN DEED BK 1481 NO 486.
- 5 BK 1931 NO 254 RIGHT OF CARRIAGEWAY 10.06 METRE(S) WIDE AFFECTING THE PART(S) SHOWN SO BURDENED IN THE TITLE DIAGRAM
- 6 BK 4024 NO 122 RIGHT OF CARRIAGEWAY 8 METRE(S) WIDE AND VARIABLE
 APPURTENANT TO THE LAND ABOVE DESCRIBED AFFECTING THE
 PART OF LOT 113 DP755232 SHOWN SO BURDENED IN DP647675

NOTATIONS

NOTE: DP648777 PROPOSED EASEMENT FOR WATER SUPPLY PIPELINE AND ACCESS

VARIABLE WIDTH

UNREGISTERED DEALINGS: NIL

*** END OF SEARCH ***

ADW Johnson Pty Ltd

PRINTED ON 29/5/2012

PO Box A1155, Sydney South NSW 1235. Phone: 02 9267 9728 Fax: 02 9267 9226

http://acssearch.urbispro.com.au

Note: Information contained in this document is provided by GlobalX Information Services Pty Ltd (ABN 99 073 436 414) www.globalx.com.au an approved broker.

LAND AND PROPERTY INFORMATION NEW SOUTH WALES - TITLE SEARCH

FOLIO: 10/735235

LAND

LOT 10 IN DEPOSITED PLAN 735235

AT TARRO

LOCAL GOVERNMENT AREA NEWCASTLE

PARISH OF ALNWICK COUNTY OF NORTHUMBERLAND

TITLE DIAGRAM DP735235

FIRST SCHEDULE

QUEENSLAND RAIL (T AB89448)

SECOND SCHEDULE (10 NOTIFICATIONS)

1	RESERVATIONS	A MD	CONDITIONS	TN TUE	CDOMINI	CDNMT (C)

2 T856146 RIGHT OF CARRIAGEWAY AFFECTING THE PART OF THE LAND ABOVE DESCRIBED SHOWN SO BURDENED IN THE TITLE DIAGRAM

T856146 EASEMENT FOR WATER SUPPLY PIPELINE AFFECTING THE PART OF THE LAND ABOVE DESCRIBED SHOWN SO BURDENED IN

PART OF THE LAND ABOVE DESCRIBED SHOWN SO BURDENED IN THE TITLE DIAGRAM

W218505 EASEMENT FOR TRANSMISSION LINE AFFECTING THE PART OF
THE LAND ABOVE DESCRIBED SHOWN SO BURDENED IN THE TITLE
DIAGRAM

5 W602421 RIGHT OF CARRIAGEWAY APPURTENANT TO THE LAND ABOVE

DESCRIBED DESIGNATED (T) IN DP735235 6 O615202 RESTRICTION(S) ON THE USE OF LAND

7 0615203 EASEMENT FOR WATERMAIN AFFECTING THE PART OF THE

LAND ABOVE DESCRIBED SHOWN AS "PROPOSED EASEMENT FOR PUBLIC UTILITIES 20 WIDE" IN DP842856

8 AC856065 RIGHT OF WAY 10 METRE(S) WIDE AND VARIABLE AFFECTING THE PART SHOWN DESIGNATED (A) IN DP1088694

9 AC856065 EASEMENT FOR ELECTRICITY PURPOSES 3 & 15 METRE(S)

WIDE AFFECTING THE PART SHOWN DESIGNATED (B) IN DP1088694

10 AC856065 EASEMENT FOR ELECTRICITY PURPOSES 3 METRE(S) WIDE AFFECTING THE PART SHOWN DESIGNATED (F) IN DP1088694

NOTATIONS

DP1084953 NOTE: PROPOSED EASEMENT

UNREGISTERED DEALINGS: NIL

*** END OF SEARCH ***

ADW Johnson Pty Ltd

PRINTED ON 29/5/2012

PO Box A1155, Sydney South NSW 1235. Phone: 02 9267 9728 Fax: 02 9267 9226

http://acssearch.urbispro.com.au

Note: Information contained in this document is provided by GlobalX Information Services Pty Ltd (ABN 99 073 436 414) www.globalx.com.au an approved broker.

LAND AND PROPERTY INFORMATION NEW SOUTH WALES - TITLE SEARCH

FOLIO: 101/1084709

 SEARCH DATE
 TIME
 EDITION NO
 DATE

 29/5/2012
 1:04 PM
 2
 30/9/2005

LAND

LOT 101 IN DEPOSITED PLAN 1084709
AT TARRO
LOCAL GOVERNMENT AREA NEWCASTLE
PARISH OF ALNWICK COUNTY OF NORTHUMBERLAND
TITLE DIAGRAM DP1084709

FIRST SCHEDULE

KEVIN CECIL WALLIN

SECOND SCHEDULE (4 NOTIFICATIONS)

- 1 RESERVATIONS AND CONDITIONS IN THE CROWN GRANT(S)
- 2 QUALIFIED TITLE. CAUTION PURSUANT TO SECTION 28J OF THE REAL PROPERTY ACT, 1900. ENTERED 25-2-2005 BK 3068 NO 927
- 3 BK 4151 NO 764 EASEMENT FOR PUBLIC UTILITIES 20 METRES WIDE AFFECTING THE PART SHOWN SO BURDENED IN THE TITLE DIAGRAM
- 4 AB766379 EASEMENT FOR ELECTRICITY PURPOSES 5 METRE(S) WIDE & 15 METRES WIDE AFFECTING THE SITE DESIGNATED (E) IN DP1087651

NOTATIONS

UNREGISTERED DEALINGS: NIL

*** END OF SEARCH ***

ADW Johnson Pty Ltd

PRINTED ON 29/5/2012

PO Box A1155, Sydney South NSW 1235. Phone: 02 9267 9728 Fax: 02 9267 9226

http://acssearch.urbispro.com.au

Note: Information contained in this document is provided by GlobalX Information Services Pty Ltd (ABN 99 073 436 414) www.globalx.com.au an approved broker.

LAND AND PROPERTY INFORMATION NEW SOUTH WALES - TITLE SEARCH

FOLIO: 102/1084709

 SEARCH DATE
 TIME
 EDITION NO
 DATE

 29/5/2012
 1:04 PM
 2
 30/9/2005

LAND

LOT 102 IN DEPOSITED PLAN 1084709
AT TARRO
LOCAL GOVERNMENT AREA NEWCASTLE
PARISH OF ALNWICK COUNTY OF NORTHUMBERLAND

FIRST SCHEDULE

QUEENSLAND RAIL

(T AB794467)

SECOND SCHEDULE (4 NOTIFICATIONS)

TITLE DIAGRAM DP1084709

- 1 RESERVATIONS AND CONDITIONS IN THE CROWN GRANT(S)
- QUALIFIED TITLE. CAUTION PURSUANT TO SECTION 28J OF THE REAL PROPERTY ACT, 1900. ENTERED 25-2-2005 BK 3068 NO 927
- 3 BK 4151 NO 764 EASEMENT FOR PUBLIC UTILITIES 20 METRES WIDE AFFECTING THE PART SHOWN SO BURDENED IN THE TITLE DIAGRAM
- 4 AB766379 EASEMENT FOR ELECTRICITY PURPOSES 5 METRE(S) WIDE & 15 METRES WIDE AFFECTING THE SITE DESIGNATED (E) IN DP1087651

NOTATIONS

UNREGISTERED DEALINGS: NIL

*** END OF SEARCH ***

ADW Johnson Pty Ltd

PRINTED ON 29/5/2012

PO Box A1155, Sydney South NSW 1235. Phone: 02 9267 9728 Fax: 02 9267 9226

http://acssearch.urbispro.com.au

Note: Information contained in this document is provided by GlobalX Information Services Pty Ltd (ABN 99 073 436 414) www.globalx.com.au an approved broker.

LAND AND PROPERTY INFORMATION NEW SOUTH WALES - TITLE SEARCH

FOLIO: 12/1075150

LAND

LOT 12 IN DEPOSITED PLAN 1075150
AT HEXHAM
LOCAL GOVERNMENT AREA NEWCASTLE
PARISH OF HEXHAM COUNTY OF NORTHUMBERLAND

TITLE DIAGRAM DP1075150

FIRST SCHEDULE

QUEENSLAND RAIL

(T AC641654)

SECOND SCHEDULE (5 NOTIFICATIONS)

- 1 RESERVATIONS AND CONDITIONS IN THE CROWN GRANT(S)
- 2 QUALIFIED TITLE. CAUTION PURSUANT TO SECTION 28J OF THE REAL PROPERTY ACT, 1900. ENTERED 18.10.2004 BK 4176 NO 957
- 3 LIMITED TITLE. LIMITATION PURSUANT TO SECTION 28T(4) OF THE REAL PROPERTY ACT, 1900. THE BOUNDARIES OF THE LAND COMPRISED HEREIN HAVE NOT BEEN INVESTIGATED BY THE REGISTRAR GENERAL.
- 4 BK 4027 NO 545 EASEMENT FOR WATER SUPPLY PIPELINE AND ACCESS 6 WIDE
 AND 5 WIDE AFFECTING THE PART OF THE LAND ABOVE
 DESCRIBED SHOWN SO BURDENED IN DP648777
- BK 4024 NO 122 RIGHT OF CARRIAGEWAY 8 WIDE AND VARIABLE AFFECTING THE PART OF THE LAND ABOVE DESCRIBED AS MORE FULLY SET OUT IN PLAN ATTACHED TO DEED BK 4024 NO 122

NOTATIONS

UNREGISTERED DEALINGS: NIL

*** END OF SEARCH ***

ADW Johnson Pty Ltd

PRINTED ON 29/5/2012

PO Box A1155, Sydney South NSW 1235. Phone: 02 9267 9728 Fax: 02 9267 9226

http://acssearch.urbispro.com.au

Note: Information contained in this document is provided by GlobalX Information Services Pty Ltd (ABN 99 073 436 414) www.globalx.com.au an approved broker.

LAND AND PROPERTY INFORMATION NEW SOUTH WALES - TITLE SEARCH

FOLIO: 2/735456

LAND

LOT 2 IN DEPOSITED PLAN 735456
AT TARRO
LOCAL GOVERNMENT AREA NEWCASTLE
PARISH OF ALNWICK COUNTY OF NORTHUMBERLAND

TITLE DIAGRAM DP735456

FIRST SCHEDULE

QUEENSLAND RAIL

(T AB89448)

SECOND SCHEDULE (3 NOTIFICATIONS)

- 1 RESERVATIONS AND CONDITIONS IN THE CROWN GRANT(S)
- 2 LIMITED TITLE. LIMITATION PURSUANT TO SECTION 28T(4) OF THE REAL PROPERTY ACT, 1900. THE BOUNDARIES OF THE LAND COMPRISED HEREIN HAVE NOT BEEN INVESTIGATED BY THE REGISTRAR GENERAL.
- 3 BK 3655 NO 553 EASEMENT FOR TRANSMISSION LINE AFFECTING PART OF THE LAND ABOVE DESCRIBED SHOWN SO BURDENED IN DP636532

 3232002 EASEMENT VESTED IN THE NEW SOUTH WALES

ELECTRICITY TRANSMISSION AUTHORITY

NOTATIONS

DP565509 NOTE: "PROPOSED EASEMENT"
DP606142 NOTE: "PROPOSED EASEMENT"
DP636532 NOTE: "PROPOSED EASEMENT"

UNREGISTERED DEALINGS: NIL

*** END OF SEARCH ***

ADW Johnson Pty Ltd

PRINTED ON 29/5/2012

PO Box A1155, Sydney South NSW 1235. Phone: 02 9267 9728 Fax: 02 9267 9226

http://acssearch.urbispro.com.au

Note: Information contained in this document is provided by GlobalX Information Services Pty Ltd (ABN 99 073 436 414) www.globalx.com.au an approved broker.

LAND AND PROPERTY INFORMATION NEW SOUTH WALES - TITLE SEARCH

FOLIO: 311/583724

LAND

LOT 311 IN DEPOSITED PLAN 583724

AT HEXHAM

LOCAL GOVERNMENT AREA NEWCASTLE

PARISH OF HEXHAM COUNTY OF NORTHUMBERLAND

TITLE DIAGRAM DP583724

FIRST SCHEDULE

QUEENSLAND RAIL

(T AC641654)

SECOND SCHEDULE (10 NOTIFICATIONS)

- 1 RESERVATIONS AND CONDITIONS IN THE CROWN GRANT(S)
- 2 EASEMENT FOR RAILWAY PURPOSES BY GOV GAZ DATED 16-11-1945 AFFECTING THE PART OF THE LAND ABOVE DESCRIBED SHOWN AS EASEMENT FOR RAILWAY PURPOSES IN DP583724
- 3 EASEMENT FOR TRANSMISSION LINE BY GOV GAZ NO. 53 DATED 29-4-1960 FOLIO 1222 AFFECTING THE PART OF THE LAND ABOVE DESCRIBED SHOWN AS EASEMENT FOR TRANSMISSION LINE 20.115 WIDE IN DP583724
- * 4 BK 2202 NO 935 RIGHT OF WAY 20.115 WIDE AFFECTING THE PART(S) SHOWN
 SO BURDENED IN THE TITLE DIAGRAM
 - 5 Q310940 COVENANT AS REGARDS PART FORMERLY COMPRISED IN MORTGAGE BOOK 2161 NO. 277
 - 6 EASEMENT FOR RAILWAY PURPOSES BY GOV GAZ DATED 16-11-1945 IS NOW VESTED IN THE SHORTLAND COUNTY COUNCIL BY TRANSFER S88923. SEE ALSO APPLICATION S294526
 - 7 I476371 RIGHT OF CARRIAGEWAY APPURTENANT TO THE LAND ABOVE
 DESCRIBED AFFECTING THE PART SHOWN SO BURDENED &
 DESIGNATED "PROPOSED RIGHT OF WAY 8 WIDE AND VAR" IN
 DP647675
- * 8 7348089 CAVEAT BY AUSTRALIAN CO-OPERATIVE FOODS LIMITED

AB11835 CAVEATOR CONSENTED

AB983376 CAVEATOR CONSENTED

* AC641653 CAVEATOR CONSENTED

* AC641654 CAVEATOR CONSENTED

* 9 9436775 CAVEAT BY AUSTRALIAN CO-OPERATIVE FOODS LIMITED

AB11835 CAVEATOR CONSENTED

AB983376 CAVEATOR CONSENTED

* AC641653 CAVEATOR CONSENTED

* AC641654 CAVEATOR CONSENTED

10 AC341949 RIGHT OF CARRIAGEWAY 8 WIDE APPURTENANT TO THE LAND

END OF PAGE 1 - CONTINUED OVER

ADW Johnson Pty Ltd

PRINTED ON 29/5/2012

LAND AND PROPERTY INFORMATION NEW SOUTH WALES - TITLE SEARCH

FOLIO: 311/583724 PAGE 2

SECOND SCHEDULE (10 NOTIFICATIONS) (CONTINUED)

ABOVE DESCRIBED AFFECTING THE LAND SHOWN DESIGNATED (A) IN DP1036152

NOTATIONS

UNREGISTERED DEALINGS: NIL

*** END OF SEARCH ***

ADW Johnson Pty Ltd

PRINTED ON 29/5/2012

Information Provided Through Rudov & Associates P/L Ph. 0403 363 936 Fax.

Title Search

LEAP Searching An Approved LPI NSW Information Broker

LAND AND PROPERTY INFORMATION NEW SOUTH WALES - TITLE SEARCH

FOLIO: 104/1084709

LAND

LOT 104 IN DEPOSITED PLAN 1084709

AT TARRO

LOCAL GOVERNMENT AREA NEWCASTLE
PARISH OF HEXHAM COUNTY OF NORTHUMBERLAND
TITLE DIAGRAM DP1084709

FIRST SCHEDULE

QUEENSLAND RAIL (T AB794642)

SECOND SCHEDULE (7 NOTIFICATIONS)

1 RESERVATIONS AND CONDITIONS IN THE CROWN GRANT(S)
2 D138913 EASEMENT FOR TRANSMISSION LINE AFFECTING THE PART(S)
 SHOWN SO BURDENED IN THE TITLE DIAGRAM
3 D433456 EASEMENT FOR TRANSMISSION LINE AFFECTING THE PART(S)
 SHOWN SO BURDENED IN THE TITLE DIAGRAM
4 F335450 EASEMENT FOR TRANSMISSION LINE AFFECTING THE PART(S)
 SHOWN SO BURDENED IN THE TITLE DIAGRAMM
5 Q628764 EASEMENT FOR WATERSUPPLY PIPELINE AND ACCESS 4.57
 WIDE AFFECTING THE PART(S) SHOWN SO BURDENED IN THE
 TITLE DIAGRAM
6 S684133 RIGHT OF CARRIAGEWAY 5.43 METRES WIDE AFFECTING THE
 PART(S) SHOWN SO BURDENED IN THE TITLE DIAGRAM
7 W124577 EASEMENT FOR TRANSMISSION LINE AFFECTING THE PART(S)

SHOWN SO BURDENED IN THE TITLE DIAGRAM
O838845 EASEMENT VESTED IN THE NEW SOUTH WALES
ELECTRICITY TRANSMISSION AUTHORITY

NOTATIONS

John

NOTE: DP606142

UNREGISTERED DEALINGS: NIL

*** END OF SEARCH ***

PRINTED ON 8/3/2012

Title Search

LEAP Searching An Approved LPI NSW Information Broker

LAND AND PROPERTY INFORMATION NEW SOUTH WALES - TITLE SEARCH

FOLIO: 113/755232

LAND

LOT 113 IN DEPOSITED PLAN 755232

LOCAL GOVERNMENT AREA NEWCASTLE

PARISH OF HEXHAM COUNTY OF NORTHUMBERLAND

(FORMERLY KNOWN AS PORTION 113)

TITLE DIAGRAM CROWN PLAN 8166.2111

FIRST SCHEDULE

QR LIMITED (T AE133844)

SECOND SCHEDULE (14 NOTIFICATIONS)

- 1 LAND EXCLUDES MINERALS AND IS SUBJECT TO RESERVATIONS AND CONDITIONS IN FAVOUR OF THE CROWN SEE CROWN GRANT(S)
- 2 LAND EXCLUDES PIPELINE SHOWN IN THE TITLE DIAGRAM
- 3 BK 1776 NO 756 EASEMENT FOR PIPELINE AFFECTING THE PART(S) SHOWN SO BURDENED IN THE TITLE DIAGRAM
- 4 EASEMENT FOR TRANSMISSION LINE CREATED BY GAZ 16-11-1945 AFFECTING THE PART OF THE LAND ABOVE DESCRIBED 20.115 WIDE AND VARIABLE SHOWN IN THE TITLE DIAGRAM
- 5 EASEMENT FOR TRANSMISSION LINE CREATED BY GAZ 11-5-1956 AFFECTING THE PART OF THE LAND ABOVE DESCRIBED 20.115 WIDE SHOWN IN THE TITLE DIAGRAM
- 6 P389091 EASEMENT FOR WATER SUPPLY PIPELINE AND ACCESS,
 AFFECTING THE PART OF THE LAND WITHIN DESCRIBED SHOWN
 AS PROPOSED EASEMENT FOR WATER SUPPLY PIPELINE & ACCESS
 15 FT WIDE AND VARIABLE IN DP565509
- 7 S291097 RIGHT OF CARRIAGEWAY AFFECTING THE PART OF THE LAND ABOVE DESCRIBED SHOWN SO BURDENED IN DP606142
- 8 S293139 EASEMENT FOR PIPELINE AND ACCESS AFFECTING THE LAND SHOWN SO BURDENED IN SHEET 12 DP499013
- 9 Z73449 EASEMENT FOR RAILWAY PURPOSES CREATED BY GOV. GAZ. 16.11.1945 NOW VESTED IN SHORTLAND COUNTY COUNCIL BY S88923 & S294526
- 10 BK 3418 NO 195 RIGHT OF CARRIAGEWAY APPURTENANT TO THE LAND ABOVE
 DESCRIBED AFFECTING THE LAND SHOWN SO BURDENED IN
 DP630062
 - Y889524 -RELEASED AS SO FAR AS IT IS APPURTENANT TO LOT 551 IN DP630062
- 11 I476371 RIGHT OF CARRIAGEWAY AFFECTING PART OF THE LAND
 ABOVE DESCRIBED SHOWN SO BURDENED AND DESIGNATED

END OF PAGE 1 - CONTINUED OVER

LAND AND PROPERTY INFORMATION NEW SOUTH WALES - TITLE SEARCH

FOLIO: 113/755232

SECOND SCHEDULE (14 NOTIFICATIONS) (CONTINUED)

"PROPOSED RIGHT OF WAY 8 WIDE AND VAR" IN DP647675. SEE ALSO BK 4024 NO 122.

PAGE 2

12 2344811 RIGHT OF CARRIAGEWAY 6.095 WIDE AFFECTING THE PART OF THE LAND ABOVE DESCRIBED SHOWN SO BURDENED IN

DP266788

13 9237067 RIGHT OF CARRIAGEWAY AFFECTING THE PART DESIGNATED

(A) IN PLAN WITH 9237067

14 AF44190 LEASE TO DAIRY FARMERS LIMITED OF LOT 1131 IN

DP1150197. EXPIRES: 1/6/2013.

NOTATIONS

UNREGISTERED DEALINGS: NIL

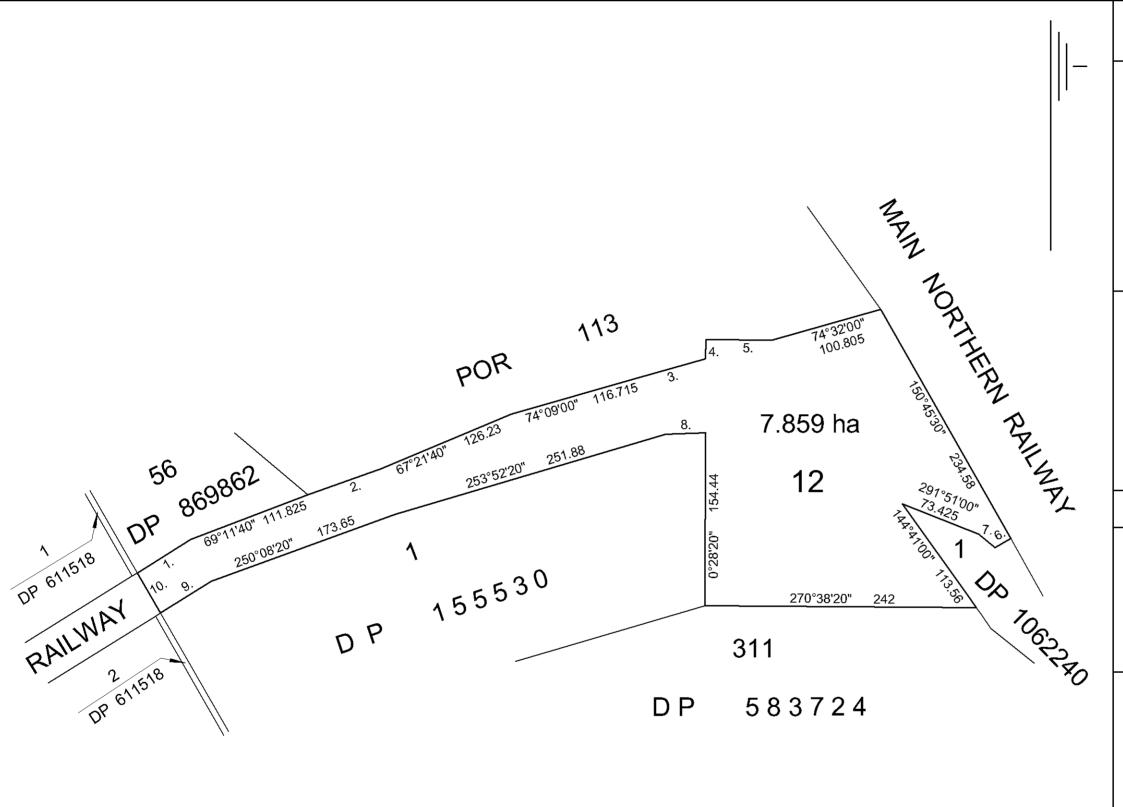
*** END OF SEARCH ***

John

PRINTED ON 8/3/2012

^{*} Any entries preceded by an asterisk do not appear on the current edition of the Certificate of Title. Warning: the information appearing under notations has not been formally recorded in the Register. Leap Searching an approved NSW Information Broker hereby certifies that the information contained in this document has been provided electronically by the Registrar General in accordance with Section 96B(2) of the Real Property Act 1900.

24.7.2006



NC	BEARING	DISTANCE
1.	58°07'40"	56.585
2.	70°51'00"	68.74
3.	74°13'00"	63.105
4.	1°00'00"	17.055
5.	90°26'00"	59.005
6.	240°46'00"	16.19
7.	309°17'00"	18.46
8.	267°30'20"	35.57
9.	238°03'20"	53.77
10.	330°07'20"	40.135

Registered:



18.10.2004

Title System:

OLD SYSTEM

Purpose: LIMITED TITLE CREATION

Ref. Map:

U6365-7

Last Plan:

C.A. 90685 PART OF THE Ø

PLAN OF, LAND COMPRISED IN

DEED BK. 4176 NO. 957

BEING PART OF POR 18 & PART OF POR 29

Lengths are in metres. Reduction Ratio - NTS

of

L.G.A.:

Sheet

NEWCASTLE

sheets

LOCALITY:

HEXHAM

PARISH:

HEXHAM

COUNTY:

NORTHUMBERLAND

THIS PLAN WAS PREPARED SOLELY TO

IDENTIFY THE LAND IN THE ABOVE DEED

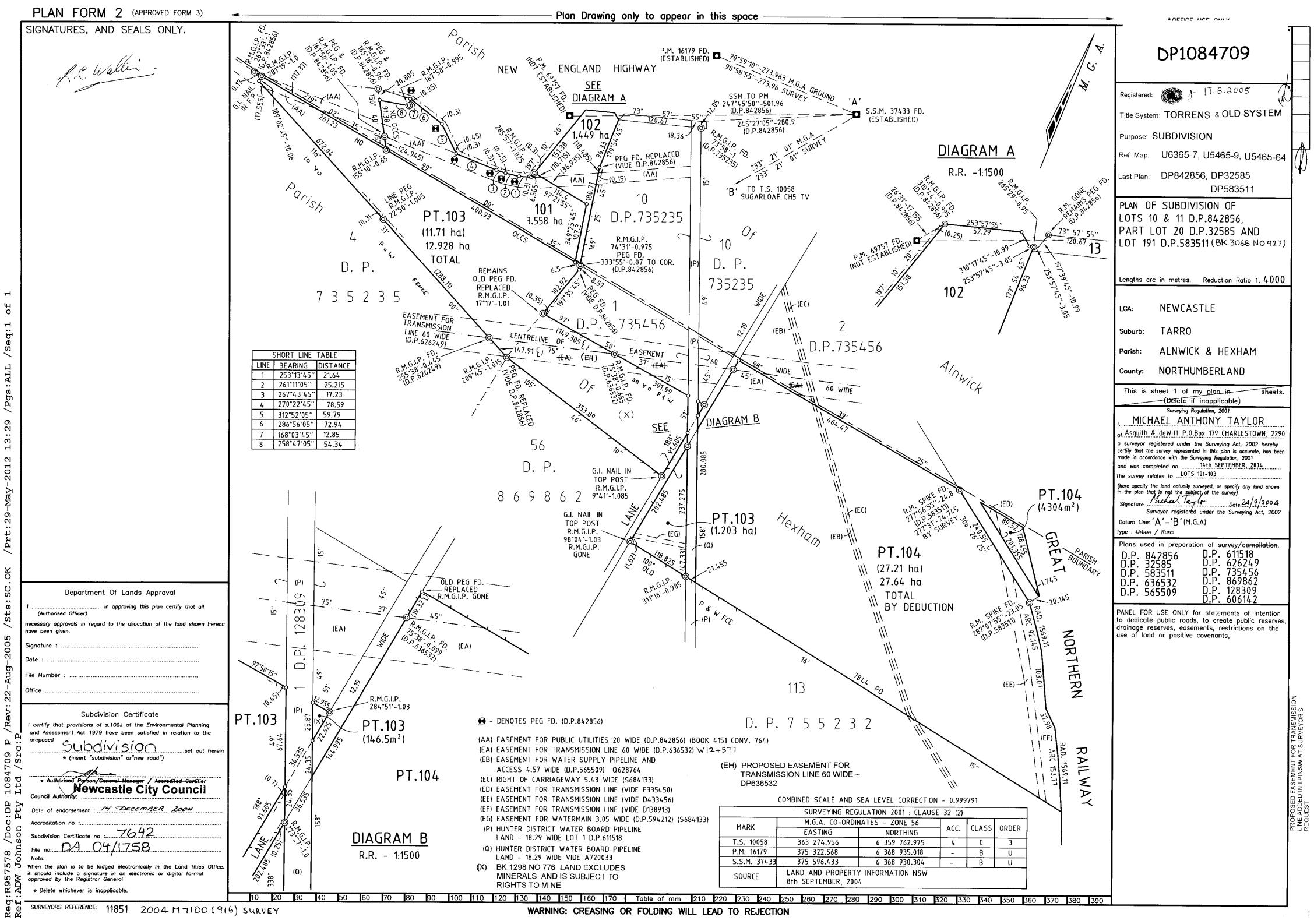
AND THE BOUNDARIES HAVE NOT BEEN

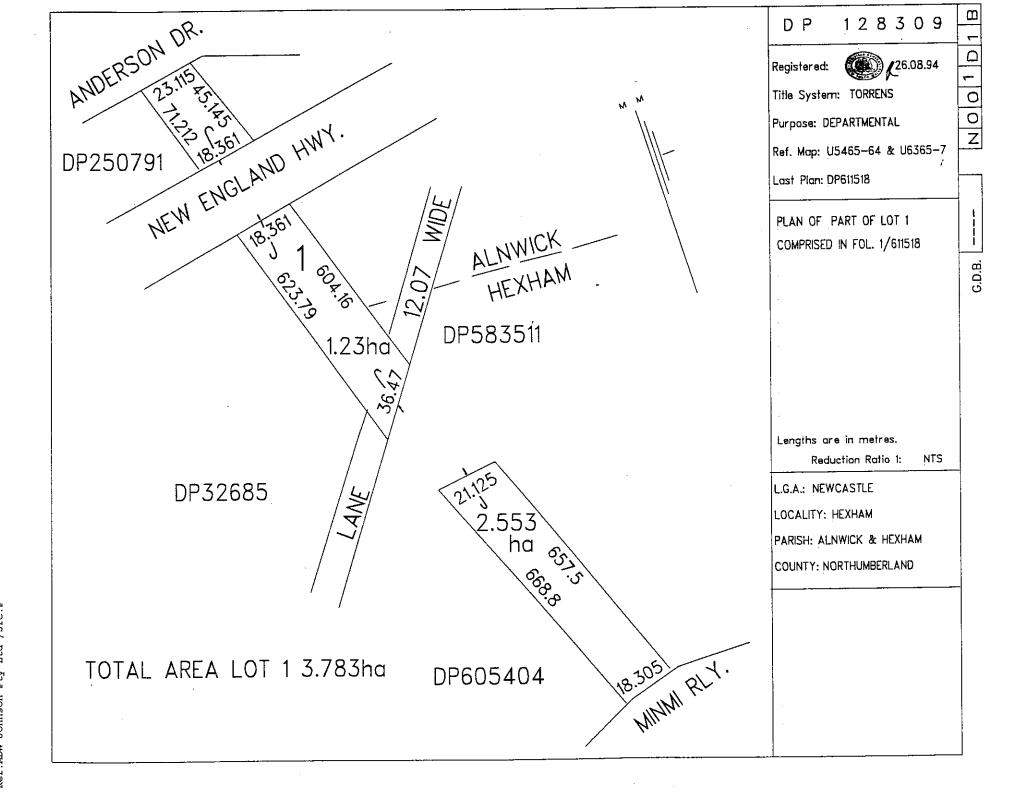
INVESTIGATED BY THE REGISTRAR GENERAL

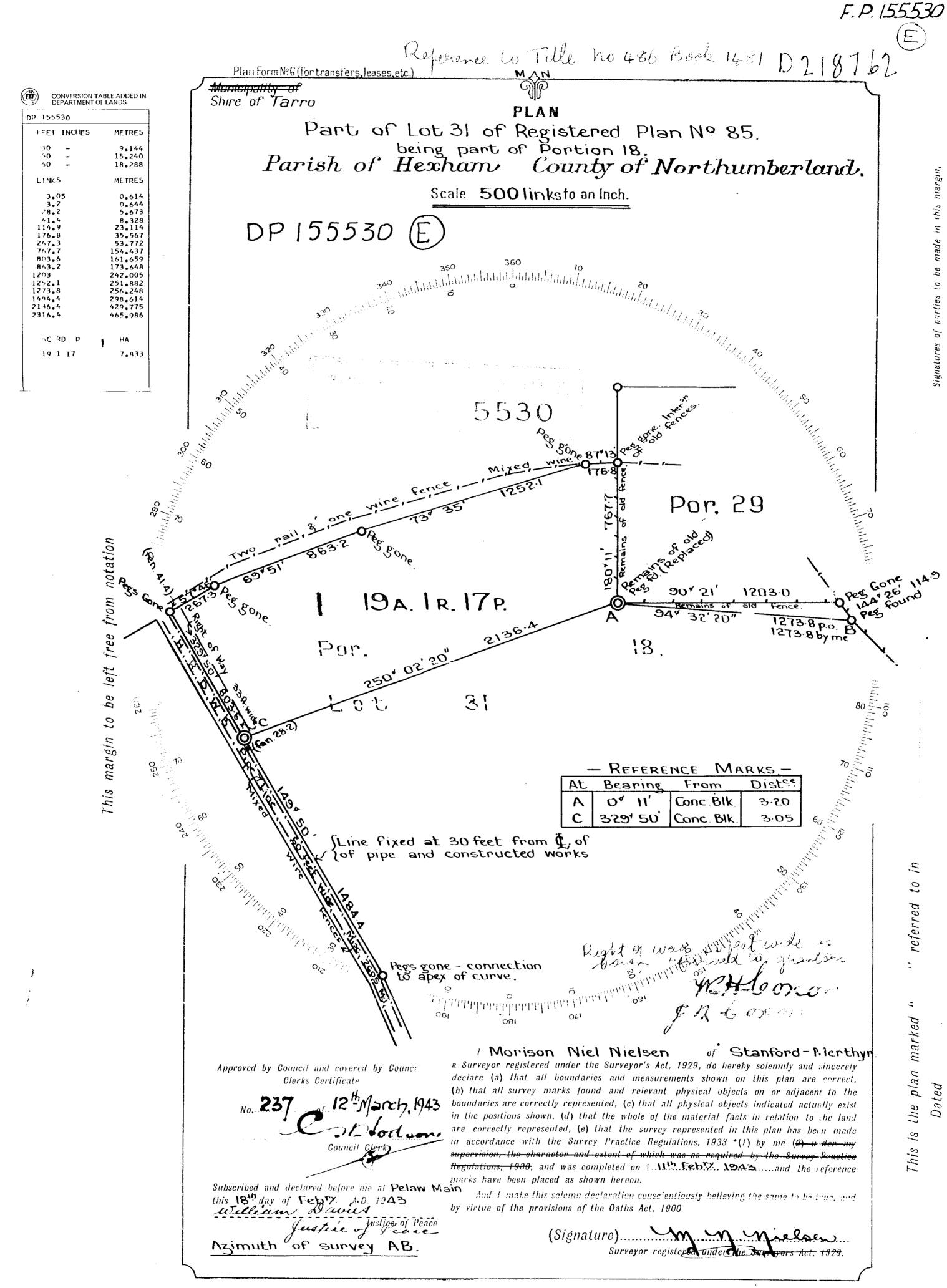
THIS PLAN IS NOT A CURRENT PLAN IN TERMS OF

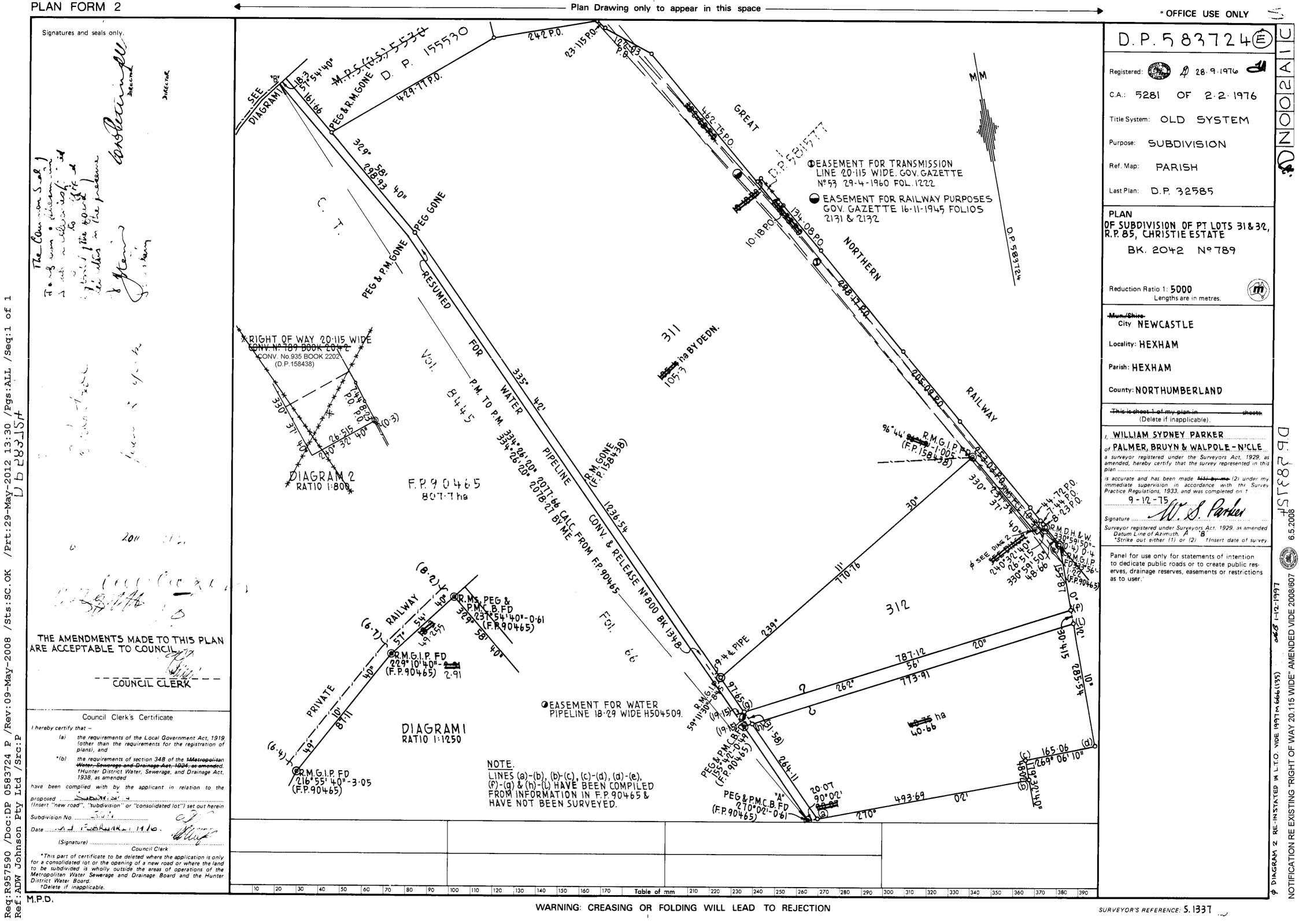
S.7A CONVEYANCING ACT 1919.

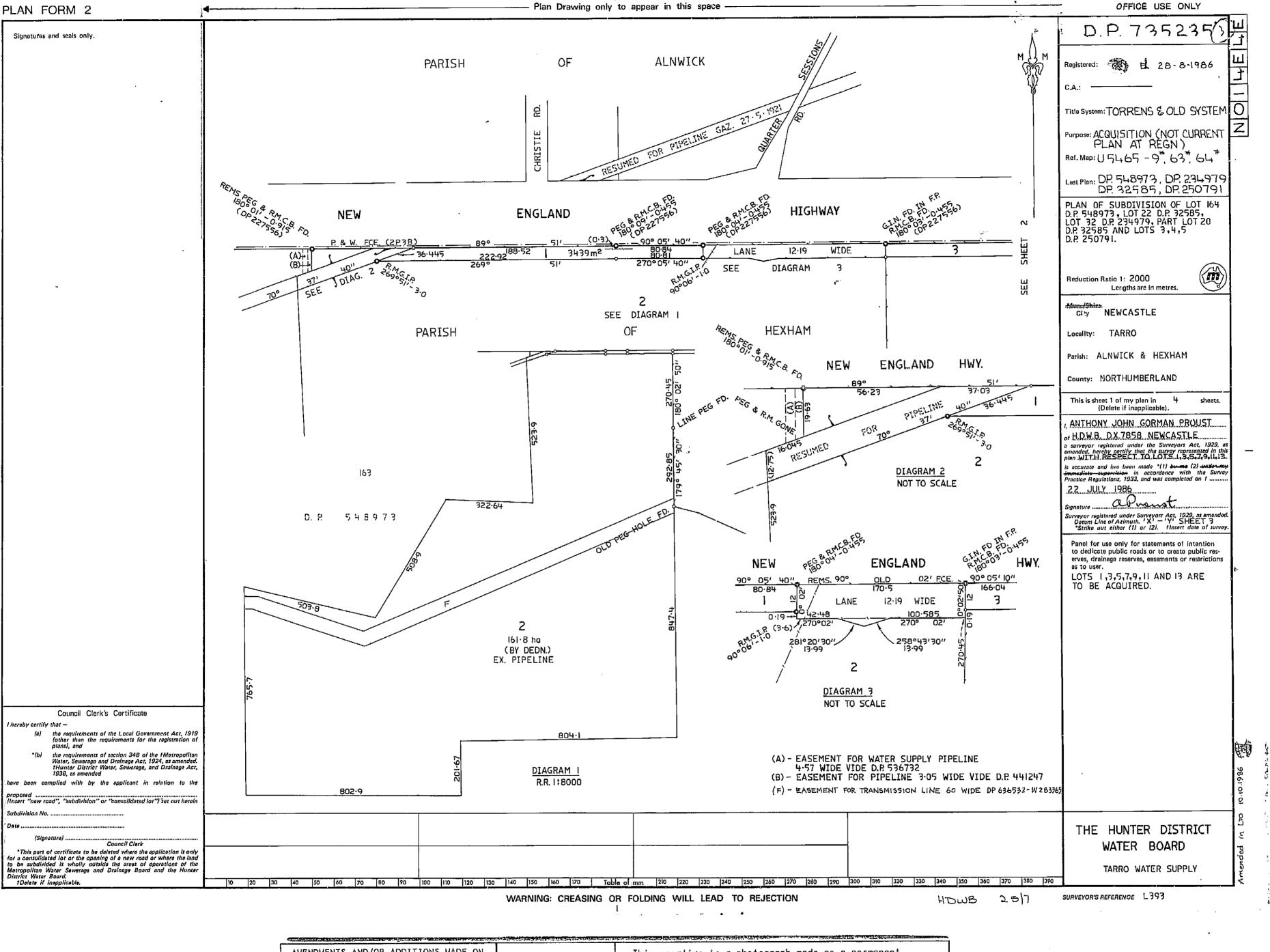
LPI Ref.: TCB18











AMENDMENTS AND/OR ADDITIONS MADE ON This negative is a photograph made as a permanent PLAN IN THE LAND TITLES OFFICE. record of a document in the custody of the Registror General this day. 20th October, 1986

